



- ☑ Develop ITS (Intelligent Transport Systems) and Service Platforms
- ▼ IOT Real-time Data Collection
- GUI Intelligent Dashboard for Data Monitoring and Management
- Al for Road Network Signal Control and Event Response Decision

Multi-Info Integration Traffic Performance Cross-Unit Info exchange Real-time Road Condition Special Event Notification Smart Signal Control

Kaohsiung City Government©2024

(PA-1)民生器

(PA-6)(備用)

(PC-12)監理

(PA-2)河東新

## Concert Transportation Better traffic dispersion

Attendances doubled, transport time halved

#### **ED SHEEREN**

Nearly 95K audience and MRT frequent intervals of 3 minutes

270K MRT passengers per day, dispersion completed in 90 minutes

#### MayDay, Coldplay and OneRepublic performing

Three events of transportation nearly 150k people,

Completed dispersion in 1 hour

#### Mass Crowed Event Transportation Time

2.5 hour In 2021 45K audience



1 hour 90K audience







Kaohsiung City Government©2024

### MaaS MeNGo Mobility as a Service Platform

- First in Asia promote MaaS
- Integrating hospitality and Carbon economy

st in Taiwan

st in Taiwan

<sup>st</sup>in Taiwan





Most Multi-Model Transportations Integration:
MRT, Light Rail, Bus, Ferry, shared-Bike
Public Transportation Ticket All-in-one

stin Taiwan - Public Transportation Ticket All-in

Net-zero Transformation: Carbon footprint with Carbon reduction discounts

ESG Green Card Cooperated with Enterprises

Registered Members and Al-based Consumption patterns Analysis

Multi-Model Transport Information Integration: Customized Travel-Plan



## **Smart Parking**

Saving at least 87 M parking tickets every year

Equals a reduction of

1.3 metric tons of carbon emissions

↑ 50% parking space turnover rate







#### **Uninterruptible Power Supply**

## **UPS** Traffic Signal

If the power is off ATS(Automatic Transfer Switch) will automatically switch to generator and UPS system, which can remain operating normally at least 4 hours



**2024** 100 More

Total 250 sites



## Emergency Vehicle Priority Signal & Intersection Anti-Collision System






## Traffic Accident Hotspot and Safety-Improved system

Integrating GIS information, Generate Traffic accident hotspots/thermal maps,

Visualized Traffic accident data and trends





- Al Electronic Fences
- Real-time Information
- Reducing Human Error
- Abnormal Event Alert

Operation Decision-making & Resources Management



**Smart Evacuation** 

2.73M registered populations with 7,523 Air Defense shelter, Capacity up to 6.11M people

Supply Demand ratio







& Flood Detention System



Flood Detection System



Public Area
Electricity Consumption
Monitoring System



Water Usage System



Solar Energy





Instant

one inspection system screen

STAR HITCH-AN IN

drone equipment inspection



Instant

Guidance

Reduction

Make up for overdue tax payments

Discovery of changes in the use of agricultural land and new constructions

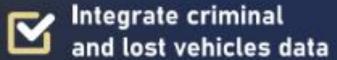
Notification of a change in land use and a reassessment of the land value tax


Establishment of property tax registration

Reducing public complaints about the retrospective imposition of taxes

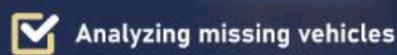


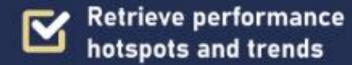
# Mobile-Police Al License-recognition system



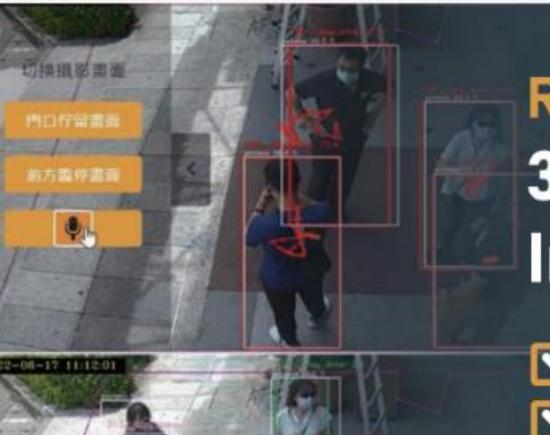


Uploading identification results, time and location data to cloud





Kaohsiung City Government©2024



## Real-time Warning







Crowd gathering/sound volume criteria



Rapidly search for event recording



event-Trigger instant notifications



Remote real-time hi-quality monitoring



Remote control for broadcast deterrence



gathered-Vehicle license plate recognition

### Al Speed Calculation From Accident Footage

e ratio: 0.12

51 line start frame: 714

romes/29.97fps = 0.50s

52-No.51 = 729-714 = 15fromes

(0.01km/0.50s)+60+60 = 75.497km/h

te lines: 52

Analyzing traffic accidents takes a lot of time to review footage repeatedly.

Al speed calculation from accident footage

Automated analysis

Original processing time

40 minutes

Time shortened

Revised processing time

5 minutes



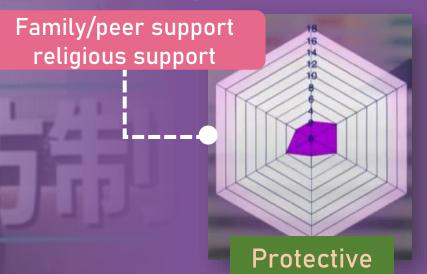
## 1st in Taiwan

#### Al Smart Poison Prevention System

Integrate surveys and risk analysis into big data Al

Create trend radar charts for "protective factors" and "risk factors."

factors





Integrate auto-alerts for precise reoffense prevention.



#### Disaster site Information collection

## Drone





Info from 2D to 3D, expanding field of view



Real-time image feedback shortens manned review time



With thermal camera for accurate fire scene assessment



Seamless Emergency Rescue

Mass casualty incidents(MCIs) First-aid Management system



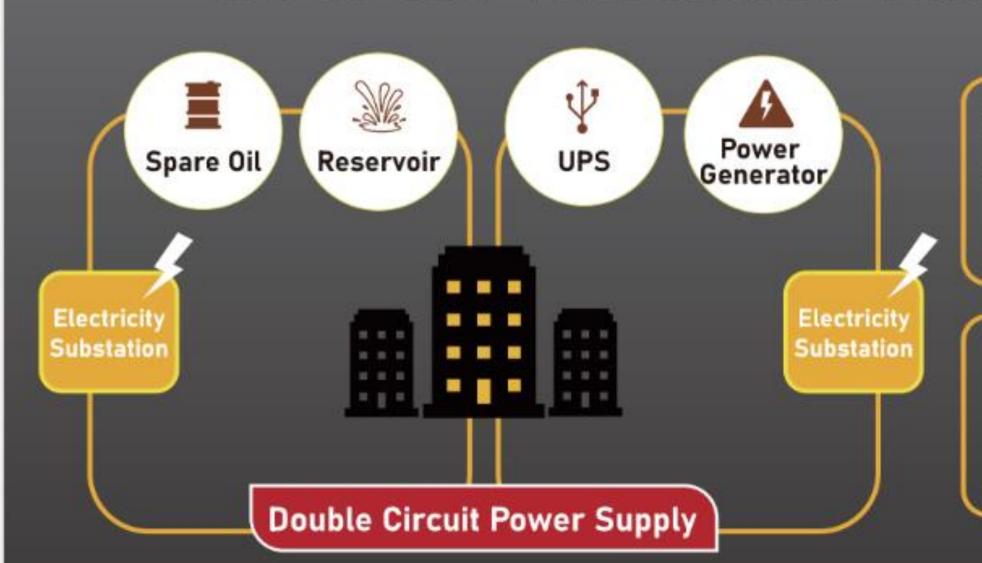
Equipped with 12-Lead EKG

Rescuing an AMI patient

KG can be sent to cloud for Al interpretation



### **UPS for Disaster Relief**



UPS for Computer commanding and dispatching

over 5 mins

Radio with storage battery, can standby

over 6 hours



High School Campus Smart Microgrid

Storing Electricity 3 Annual Cost 400 K

Renewable Energy Storage System

- Clustered Household Energy Storage Management System
- Power Stability Technology for Power Dispatch Technology Community Energy Storage Systems



Kaohsiung City Government©2024

## Green Energy Management Information integrating

Generation

Storage

Smart Grid

Real-Time Information

Green Energy Certificate

Various Renewable Energy Project Sites

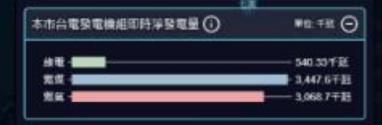
今日预告尚鲜音图字 17.10 W

今日最大併開業力 3021.2 萬莊

A CONTRACTOR OF THE PARTY OF TH

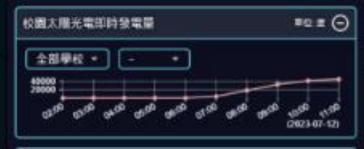
https://kems.kcg.gov.tw/dashboard

#### Kaohsiung City Government©2024











## Smart Streetlight Smart Management





選中心



Digitalization Streetlight Data Integration with Geographic Information

Real-time Fault Information Reporting Swift Dispatch and Trajectory Tracking Repair Documents Cloudificatio24




## Pipeline-digging Dashboard

Easy-access catchup for engineering projects

Real-time Monitoring of Construction Images

- Avoid construction areas
- Understand the status of pipeline-digging worksite
- Public oversight and share municipal achievements





- Year-round Protection
- Real-time monitoring of citywide pipeline excavation project construction activities on regular days
- Utilizing pipeline mapping data to assist on-site firefighting or construction units in emergency response and management



Real-time construction site monitoring



 Public pipeline map information inquiry



#### Securing Citizen Safety First in Taiwan

### Landslides' **Emergency Response**



Within Lhours, Ensure residents evacuate completed



Preventive Evacuation Message Sending



Landslide Alert and Response Information https://drpess.geekers.tw/



## Confined Space Operations Safety

#### **Confined Space**

 Long-Term confinement with restricted entry and exit methods

 Unable to maintain adequate clean air through natural ventilation

#### Operations Safety

Ventilation Equipment

Gas Detection

**Education and Training** 

— Daily Supervision and Auditing



## Al Air Quality Monitoring Smart Video Surveillance And Inspection Platform

Total

41 Case

Compared to previous years



**Total Fines** 

50% \ 25.23<sub>M</sub>

Real-time Image Feedback and Recognition

**Fully Prevent Emissions** 

Real-time Notification and Response

Compile Abnormal Information

Weather **Monitoring** 






3D Real-time Water Resource Management

Sewer System
Rivers and Drainage, surface
Weather Information

Al Analysis of Overall River system data and Disaster Prevention Notification





## City Digital Twin Platform

### Smart Governance

- Taiwan's 1st city construction management and decision support platform
- First integration of Digital Twin, Big Data, and AloT
- A 1.5 square kilometer triangular area in Zuoying District

Enhance

Management efficiency

Strengthen

Smart decision-making

**Effective** Apply disaster response strategies

**Smart** Governance **Smart Disaster** Prevention

**Smart Engineering** 

Smart **Decisions** 




### City Digital Twin Platform-Diverse Domains

Digital Model



Environmental Risk Analysis

Flood Extent Analysis



**Building Carbon And** Water Footprint Analysis





**Underground** 3D Pipelines



**Construction Data** 

Road Excavation Permits And Live Construction Footage







Safety Monitoring

Bridge Slope Safety Monitoring







Real-time Footage

**Building Structure** Safety Report







**Drills And Simulations** 

Critical Road Earthquake Risk Analysis









### **Waste Water Monitoring Center**

Smart Central Monitoring

Online Data Equipment Refurbishment Energy & Water Automation

Real Time Control Visualization

Specialization

Infrared Automatic Following CCTV Wireless Transceiver/ Receiver Module

Smart Inspection

#### Fengshan Water Resources Center

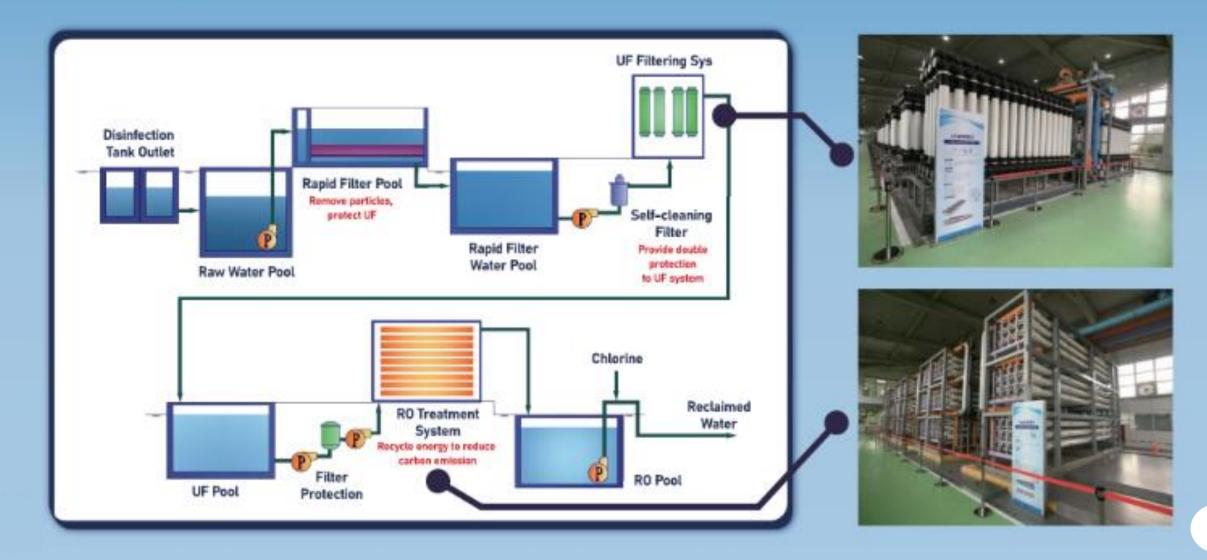
## Remote Monitoring System

**⊘** 24/7 Continuous Monitoring

Prevent Fengshan sewage sewer system from inflow of waste oil

**CCTV Car-Plate Water Quality** Cross Bureau **Smart Manhole** Monitoring Station **Cover Sensors** Recognition System Reporting Platform 130

## Systemic Reclaimed Water









United Springer Nanzih Wastewater Recycling Plant

First in Taiwan

# Re-Claimed Water Supply 36

# Kaohsiung Healthcare 4.0

**Ubiquitous Healthy City** 

People



Family



**Health Provider** 

Government



Healthcare Equipment IoT

Remote Consultation, Hsiung Healthcare Cloud on LINE@, AI mental wellness room, health management, and the establishment of a comprehensive health data database

(\*) Collaborative Health Data

Connecting Medical Institutions up to 250 for data sharing and collaboration

152 smart health care stations have served 290k citizens with 1m usages

Citizen-Centric Care

Applied in OVER 50 Healthcare scenarios, including suicide prevention, mental health support, cancer screening etc.

Up to 22 health management modules, citizen satisfaction reaches 90%

# X-ray Anomaly Recognition

Al-optimized Medical Precess



Al-based Proactive
✓ Detection of Suspected COVID-19 Cases



Abnormal notification
Assessing the severity
of Pneumonia



Suspected Case:

6,238



# Real-Time Emergency Rescue Communication





Hospital Emergency Capacity



ICU Capaaity



Special Antidote, snake venom serum Inventory



Special Equipment Inventory



Notify the target hospital in advance of ambulance cases



Hospital



Rescue time

60<sub>min</sub> 2<sub>min</sub>



**Elderly Fall Prevention rate** 



**ISAFE**Smart Health Care System

Detecting patient conditions through the system and instantly notifying for action.

Privacy protected

Forestalling

mmWave Radar Sensing

**Proactively caregiving** 

Immediate rescue

Time-of-Flight Device Deidentified Object Recognition



Real-time De-Identification 3D Image





# Health365 Healthcare Platform App

7 municipal hospitals and 36 long-term care stations have joined

Gamified health points system promotes

## Self-health Management among citizens

- Physiological measurements, exercise status, and dietary records
- Provide health videos, remote medical consultations, and disease risk assessments
- Link hospital health check reports and National Health Insurance health records

Kaohsiung City Government@2024



## Taiwan's 1<sup>st</sup> Vehicle, Heading To Remote Areas!

Mobile gym tour vehicle

Heading to Zuoying, Nanzih, Meinong, Qishan, and Dashu

5 Districts with a total of 10 Locations!

- Mobility

  Moving fitness centers to the community to overcome accessibility limitations
- Professionalism
  Hardware and software fitness equipment, equipped with professional trainers and physical therapists
- Systematic
  Designing courses to address issues such as sarcopenia and osteoporosis in the elderly.

  42

#### Kaohsiung City Government@2024

# Senior Fitness Club Kaohsiung has 17 senior fitness clubs, the most in the country



Largest in Taiwan: Fengshan Sports Park creates a fitness center for seniors



Using Al Fitness Equipment and Smart Coaching records for health data analysis and intelligent guidance.



Muscle strength to prevent falls



Years of healthy life expectancy



Rhe risk of bed confinement disability



Habit of regular exercise



Kaohsiung City Government©2024

# Smart Long-term Care Comprehensive Elderly Care Platform

Adopted by 35 medical institutions

Over 2,000 users



Integration
Real-time
Care
Health Education
Data

Hospitals, Clinics, and Long-term Care Service Units

Instant contact with caregivers; hospitals and clinics provide quick responses

Care Recipients and Their Families

Care Recipients and Their Families

Care Recipients and Their Families

Provide education on chronic disease management

Daily upload and management of care recipients' physiological data

# Smart Sports Technology

5 sports centers in Kaohsiung Qianjin, Zuoying, Lingya, and Yancheng Sports Centers, and Fengshan Sports Park.

#### Break through venue constraints

- ICAROS flying device → combines with 3D scenes to immerse users in the sky
- White-water rafting and smart archery→ simulate real-world environments combined with gaming
- Esports cycling→ Virtualize the offline Round-Taiwan race and Kaohsiung sightseeing routes, accurately replicating gradients and providing resistance

#### Smart system assistance

- SAFESWIM AI drowning prevention system→ Enhances drowning prevention features
- EUINX smart capturing system→ Provides data recording services

Citizen Health Self-management

Promote Regular Exercise Among Citizens

Increase **Exercise Diversity** 

Kaohsiung City Government@2024

# Kaohsiung Agrinfo Mastering the Trends

**Al Fruit Ripeness** detector Papaya



**Smart Prevention** 



Recommendations



#### **Smart Production and Marketing**

Analysis of over 300 Vegetable and Fruit Production and Sales Cases

#### Received multiple International Awards









Gartner Eye on Innovation Awards

For government 2022

Time and **Labor Saving** 



sites with water, land, and air

Inspection Time Saving over 50%

Drone Spraying Saves 66% of Labor

applications across 640 hectares



Kaohsiung City Government©2024

## **Kaohsiung Plant Doctor**



Integrating crop data and agricultural meteorological data for real-time alerts

## Plant Doctor Diagnosis System

Establishing a diagnostic system based on the characteristics of plant diseases and pests

#### Treatment for Crops

Provide prevention and treatment methods based on doctor's back-end diagnosis



### 2024 Kaohsiung Smart City Exhinition

Kaoshiung Theme Pavilion

13 bureaus showcased25 application Solutions

**International Guests** 

Representatives from 20 countries 3 international organizations 19 cities with over 200 international guests attending and more than 50 business exchange section held

Media Exposed
500+domestic and
international reports. Over
39,300 related search results

Medical Theme Pavilion

15 medical institutions and universities focusing on green health care and precision health

**Exhibition Scale** 

150 exhibitors with 550 booths, 40k visitors

Media Exposed

Over 3 days, 43 themed guided tours were held, with a total of 710 participants

Forum Activities

17 trend forums with 100+ expert speakers, attracting 2,000 engaged participants

Focus Forum
Smart Hospital Directors
Conference,
Smart Harbor Forum
Sustainable City Forum
(CityCOP).

# Award-Winning



Smart City Asia Pacific Award



Smart City Asia Pacific Award





SEOUL SMART CITY PRIZE



ASOCIO ICT Award





Excellence Contribution Award



**Excellence Contribution Award** 



2021 Smart City Innovation Application Award



2022 the 5th APEC Energy Smart Communities Initiative Program Low Carbon Model Towns - Gold



Energy Smart Communities Initiative **Best Practices Awards** 



2023 Global Innovation and Tech Excellence Awards

Innovative Effects Solutions Award (Public Sector)





2022 Global Innovation Circular Economy Award (Public Sector)



2022 Global Innovation and Tech Excellence Awards Circular Economy Award (Public Sector



Merit Award

Digital Opportunity Inclusion Award (Public Sector)





#### **International Awards**

Year	Awards
2023	<ul> <li>Seoul Smart City Prize-Special Mention in Partnership with GGGL</li> <li>ASOCIO ICT Award-Health Tech Award Global Innovation and Tech Excellence Awards</li> <li>Merit Award-Innovative EHealth Solution Award (Public Sector)</li> </ul>
2022	<ul> <li>APAC Digital Champior Government Eye on Innovation Awards</li> <li>Global Innovation and Tech Excellence Awards 2022         Merit Award- Digital Opportunity/ Inclusion Award         (Public Sector) Sustainable Growth Award/ Circular         Economy Award (Public Sector)</li> <li>IDC Smart Asia/ Pacific Awards (SCAPA)</li> <li>APEC Energy Smart Communities Initiative (ESCI) Best         Practices Awards Program</li> <li>Low Carbon Model Towns-Gold, Smart Transport-         Silver</li> </ul>
2021	GO SMART Awards

#### **Domestic Awards**

Year	Awards
2024	Smart City Innovation Application Award
2023	<ul> <li>City of Excellence Award-environmental group- Preferred, social progress group-Preferred</li> <li>Smart City Innovation Application Award-Smart Agriculture, Smart Transportaion</li> <li>Smart City Excellence Contribution Award-Smart Transportation</li> </ul>
2022	<ul> <li>Smart City Innovation Application Award</li> <li>ITS Word Congress Hall of Fame- Local Government Award</li> <li>Cloud Computing &amp; IOT Award-Outstanding Application Award</li> <li>Smart City Excellence Contribution Award-Smart Service</li> </ul>
2021	<ul> <li>Smart City Excellence Contribution Award-Smart Governance</li> <li>Smart City Innovation Application Award</li> </ul>

